PULU INDIGENOUS PROTECTED AREA PLAN OF MANAGEMENT



Arafura Consulting and the Pulu IPA Committee

June 2009



Plate 1. View of Kuyaman Kubay (Kwoiam's Throwing Stick) / Kawmayn, Pulu. Photographed by Haddon in 1898.

Arafura Consulting PO Box 4115 Melbourne University VIC 3052

This report may be cited as:

Hitchcock, G., McNiven, I.J. and the Pulu IPA Committee. 2009. Pulu Indigenous Protected Area Plan of Management. Melbourne: Arafura Consulting. June 2009.

TABLE OF CONTENTS

	SUMMARY	Vi
	LIST OF ACRONYMS	vii
	NOTE ON ORTHOGRAPHY AND GLOSSARY	. viii
P	ART 1: ABOUT THIS MANAGEMENT PLAN	1
	THE AREA OF THE IPA	1
	THE DECISION TO MAKE AN IPA	1
	THE CONSULTATION PROCESS	5
	GOEMULGAW VALUES FOR MANAGEMENT	5
	GOEMULGAW VALUES - CULTURAL SIGNIFICANCE	6
	FLORA AND FAUNA	8
P	ART 2: THE PLANNING FRAMEWORK	11
	IUCN CATEGORIES	11
	IUCN Category III	11
	IUCN Category V	11
	GOVERNANCE	11
	RANGERS	11
	EXISTING AND POTENTIAL PARTNERS	13
	RELATIONSHIP TO OTHER DOCUMENTS AND STRATEGIES	14
P	ART 3: MANAGEMENT ISSUES AND ACTIVITIES	15
	VISITATION MANAGEMENT	15
	Red Zone:	15
	Yellow Zone:	16
	General Visitation Protocols	17
	Immediate Priority Actions – 12 to 18 months	17
	High Priority Actions – within the next three years	18
	Moderate Priority Actions – within the next five years	18
	FIRE MANAGEMENT	19
	General Fire Protocols	19
	Immediate Priority Actions – 12 to 18 months	19
	High Priority Actions – within the next three years	19
	Moderate Priority Actions – within the next five years	19
	CULTURAL HERITAGE	20
	Immediate Priority Actions – 12 to 18 months	20

High Priority Actions – within the next three years	20
Moderate Priority Actions – within the next five years	20
TERRESTRIAL AND MARINE ENVIRONMENT	23
Immediate Priority Actions – 12 to 18 months	23
High Priority Actions – within the next three years	23
Moderate Priority Actions – within the next five years	23
INTERPRETATION AND EDUCATION	24
Immediate Priority Actions – 12 to 18 months	24
High Priority Actions – within the next three years	24
Moderate Priority Actions – within the next five years	24
CAPACITY BUILDING	25
Immediate Priority Actions – 12 to 18 months	25
High Priority Actions – within the next three years	25
Moderate Priority Actions – within the next five years	25
REFERENCES AND BIBLIOGRAPHY	26
APPENDIX 1: MAP OF PULU – PLACES, CULTURE SITES, ZONING	29
APPENDIX 2: CONTACT DETAILS FOR THE PULU IPA COMMITTEE	31
APPENDIX 3: FAUNA OCCURRING ON PULU, OR TO LIKELY TO OCCUR THERE	32
APPENDIX 4: VEGETATION CLASSIFICATIONS (STANTON <i>ET AL</i> . 2008)	41
APPENDIX 5: IUCN GUIDELINES FOR PROTECTED AREA MANAGEMENT CATEGORIES	

FIGURES	
Figure 1.	Pulu and Mabuyag in relation to Torres Strait1
Figure 2.	Detail of Mabuiag 1:50,000 Topographic Map Sheet 7378 3, showing location of Pulu in relation to Mabuyag
Figure 3.	Haddon's sketch of the Pulu kod site, 1898 (Haddon 1898:245)10
Figure 4.	Detailed plan of the Pulu kod site, 2001 (McNiven et al. in press)10
PLATES	
Cover:	View of Kuyaman Kubay (Kwoiam's Throwing Stick) / Kawmayn, Pulu, 2001 (Photo: Ian McNiven).
Plate 1.	View of Kuyaman Kubay (Kwoiam's Throwing Stick) / Kawmayn, Pulu. Photographed by Haddon in 1898ii
Plate 2.	The balancing rock, Zeibu, at Pulu. Photographed by Haddon in 1898vi
Plate 3.	Aerial view of Pulu, 19 June 2008 (Photo: Garrick Hitchcock) 4
Plate 4.	Goemulgal meet to discuss the Pulu IPA, Mabuyag, 5 June 2008. (Photo: Garrick Hitchcock)
Plate 5.	Recording a rock-art site on the south-eastern side of Pulu, 28 November 2008 (Photo: Ian McNiven)
Plate 6.	Vegetation among boulders in the vicinity of Baidamau Mudh (Tigershark Rockshelter), Pulu, 17 June 2008. Lewis Whap, Terrence Whap and Ian McNiven in picture (Photo: Garrick Hitchcock)
Plate 7.	Roosting Coastal Sheathtail Bats (<i>Taphozous australis</i>) at Mask Cave, Pulu, 17 June 2008 (Photo: Garrick Hitchcock)
Plate 8.	Skink (Carlia sp.) on Pulu, 17 June 2008 (Photo: Garrick Hitchcock) 9
Plate 9.	Iona Mooka and John Bani participating in excavations of Baidamau Mudh (Tigershark Rockshelter), Pulu, 1999 (Photo: Ian McNiven)
Plate 10.	Mumuguw Buth (Mumuguw Beach), with the balancing rock Zeibu visible at its northern end, 19 June 2008 (Photo: Garrick Hitchcock)18
Plate 11.	Terrence Whap standing beside Menguyzi Kula, 17 June 2008 (Photo: Garrick Hitchcock)
Plate 12.	The <i>kod</i> site with Koey Sibuy dugong bone mound and people standing next to sacred clan fireplaces. Photographed by Haddon in 189822
Plate 13.	Thomas Mene, Aaron Whap and Matthew Paipai mapping Koey Awgadhaw Kupay <i>bu</i> shell arrangement at the Pulu <i>kod</i> , 2001. Koey Sibuy dugong bone mound located immediately left of tripod (Photo: Ian

SUMMARY

This Plan of Management has been developed to progress the establishment of an Indigenous Protection Area (IPA) over Pulu, an islet of immense cultural significance to the Goemulgal, the people of Mabuyag (Mabuiag Island), western Torres Strait, north-eastern Australia. The plan has been developed by Goemulgal to manage this special place, in keeping with customary practices, together with support from government agencies and other partners.

Goemulgal already have experience of the IPA program, being one of five communities with representatives on the Committee for the Warul Kawa IPA, declared in 2001. It is the wish of the Goemulgal to expand their engagement with the program to include Pulu and surrounding islets and sea country.

The Plan sets out the cultural and natural values of Pulu, and the management and conservation projects that the Goemulgal have identified as necessary to help them to look after their sacred islet, as their ancestors have done for millennia.

Funding for this plan has been provided by the Commonwealth Department of Environment, Water, Heritage and the Arts (DEWHA). The consultation process has been supported by the Land and Sea Management Unit (LSMU) of the Torres Strait Regional Authority (TSRA).




Plate 2. The balancing rock, Zeibu, at Pulu. Photographed by Haddon in 1898.

LIST OF ACRONYMS

AIATSIS Australian Institute of Aboriginal and Torres Strait Islander Studies

AM Australian Museum, Sydney

DERM Queensland Department of Environment and Resource Management

DEWHA Commonwealth Department of the Environment, Water, Heritage and the Arts

EPA Environmental Protection Agency

IPA Indigenous Protected Area

IUCN International Union for the Conservation of Nature

LSMU Land and Sea Management Unit

MTSRF Marine and Tropical Sciences Research Facility

NAILSMA Northern Australia Indigenous Land and Sea Management Alliance

NRM Natural Resource Management

NTO Native Title Office

QM Queensland Museum

RNTBC Registered Native Title Body Corporate

SES State Emergency Service

TSRA Torres Strait Regional Authority

NOTE ON ORTHOGRAPHY AND GLOSSARY

The Goemulgal speak Mabuyaagi, one of four dialects of Kala Lagaw Ya, the Western Torres Strait language. Several orthographies have been developed for the language.

In recent years a number of Goemulgal have received linguistic training (e.g. at Bachelor College, Darwin). Together with renewed interest in their language, this has led to the development of their own preferred orthography, which is used in this Plan of Management.

bau beach

dhoey clearing (e.g. open grassland)

Goemulayg a Mabuyag person

Goemulgal the Mabuyag people (including people with ancestral connections to

Mabuyag)

Goemulgaw belonging to Mabuyag people

kula rock / boulder on land

kurasar rock / boulder in the sea

mina pawa good ways / appropriate behaviours

pad hill

thag mangroves

Part 1: About this Management Plan

THE AREA OF THE IPA

Pulu is a small, granite-strewn and sparsely wooded islet, lying just off the western shore of Mabuyag (Figures 1-2, Plate 3). It is located at Latitude 9° 57' 25" South, Longitude 142° 9' 46" East. It is roughly rectangular in shape, on a NW-SE axis, and measures approximately 570 x 360 metres. Huge granite boulders (*kula*) are scattered along the beaches (*bau*), slopes and hill (*pad*) of the islet, some perched on top of one another. Small, sandy coves, enclosed by boulders, are found on the southern, eastern and northern shores, while mangroves line the western side of the islet.

The islet is described as Lot 27 on Survey Plan TS275 in the Parish of Orman, County of Torres, and has an area of about 15.1 hectares. The proposed boundary of the first stage of the Pulu IPA is the islet itself, that is, all areas on the landward side of the high water mark.

On 6 July 2000, the Federal Court of Australia determined that native title exists over Mabuyag, Pulu, and other small islets, which is recognition in Australian law of Goemulgaw ownership of their islands, in accordance with their traditional laws and custom (*Mabuiag People v. Queensland* [2000] FCA 1065). The native title is held by the Goemulgaw (Torres Strait Islanders) Corporation RNTBC, on behalf of all Goemulgal.

THE DECISION TO MAKE AN IPA

For over a decade, the Mabuyag community has hoped to progress the establishment of an IPA over the culturally significant islet of Pulu. The desire for an IPA reflects the ongoing commitment of the Goemulgal to protect Pulu and its sacred values and an understanding that the IPA program is consistent with, and respectful of, Goemulgaw cultural values.

During this period, the Goemulgal, together with the people of Boigu, Dauan, Saibai and Badu, decided to establish an IPA over Warul Kawa (Deliverance Island, also known as Leberen) and its surrounding reef flats. This IPA was declared in April 2001 (Commonwealth of Australia 2007).

Over one hundred years ago, English anthropologist A.C. Haddon described how Goemulgal managed the sacred islet of Pulu. Goemulgal continue to look after the island today, and now want to combine these practices, based on their own traditional laws and customs, with Western approaches to protected area management.

The Goemulgal vision for the Pulu IPA sees the development of their protected area in three stages:

- 1. Pulu Islet itself;
- 2. Widul, Mipa and possibly other islets;
- 3. Surrounding areas of sea country, including part of the home reef and seagrass beds.

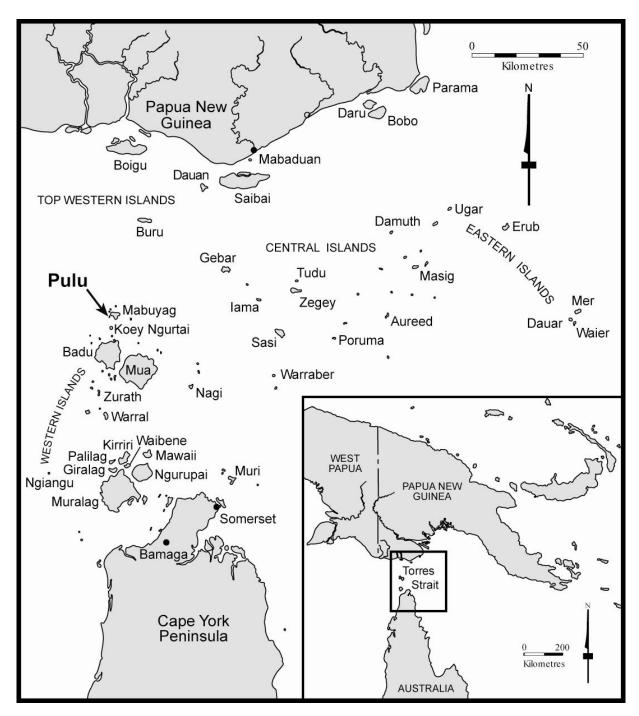


Figure 1. Pulu and Mabuyag in relation to Torres Strait.

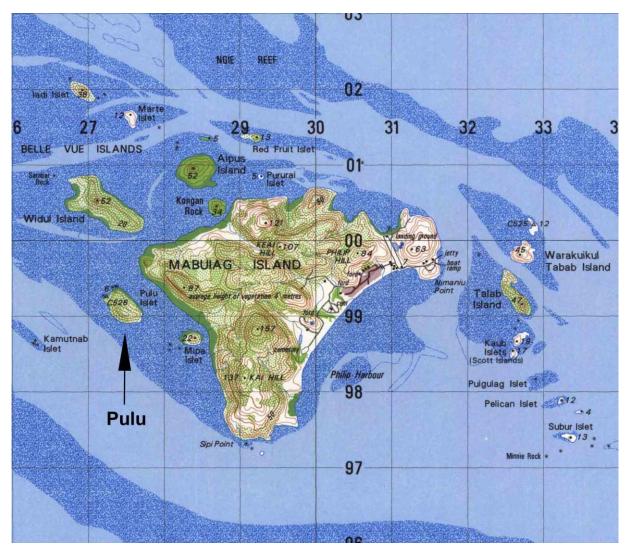


Figure 2. Detail of Mabuiag 1:50,000 Topographic Map Sheet 7378 3, showing location of Pulu in relation to Mabuyag.



Plate 3. Aerial view of Pulu, 19 June 2008 (Photo: Garrick Hitchcock).



Plate 4. Goemulgal meet to discuss the Pulu IPA, Mabuyag, 5 June 2008. (Photo: Garrick Hitchcock).

THE CONSULTATION PROCESS

Community meetings about a possible IPA over Pulu have taken place since 1998, in tandem with discussions about the Warul Kawa IPA. In June 2008, community consultations took place on Mabuyag on two separate occasions, which led to the development of this Plan of Management. At public meetings, workshops with the IPA Committee, and one-on-one consultations with Traditional Owners, a range of objectives, priorities and activities for the management of the cultural and natural resources of Pulu were identified. The Plan was ratified at a community meeting held at Mabuyag on 17 April 2009, at which time the community made the decision to declare Pulu an IPA.

GOEMULGAW VALUES FOR MANAGEMENT

Goemulgaw thumayawayay pawa iman muynu, apasin, muruyguw ngulayg-a-kuykumabaygaw kupay.

Free translation: In Goemulgaw conservation, you will find humility, ancient ways and dignified inheritance of leadership.

Goemulgaw principles for management are based on reference to Pulu's singular cultural significance, as a place of authority, knowledge, story, hunting magic ceremony, mortuary ritual, initiation, dance and performance:

Muruyguw ngulayg - Ancestral knowledge

Apasin – Respect, humility and humbleness

Buway garkaziw-a-kuykumabaygaw niyaylag - The sitting place of authority and leadership

Uthuylag kerngew – The sleeping place of the initiates

Yaburaw sagulaw lag – The place of dance, including the Yabur dance

Adhiw lag-adhilnga - The story place

Goemulgaw kupay - The Goemulgal worldview

Goemulgaw conservation philosophy is founded on *mina pawa* (appropriate and respectful ways), in particular, respect of traditional values and the collective knowledge and wisdom of Elders. This respect extends to the responsibility of on-going active management of ancestral places to honour the ancestors and spirits of places. Such management also helps ensure the spiritual and material nourishment and collective well-being of current and future generations of Goemulgal. As Islanders and a sea people, Goemulgal have always sought to build alliances based upon mutual respect and trust. In this sense, the Goemulgal embrace the opportunity to work in partnership with various outside agencies through the Pulu IPA Committee to maintain the cultural and natural values of Pulu.

Goemulgaw wish their perspectives and worldview to structure and guide future actions on Pulu. At the same time, the community acknowledges and respects the information and benefits that flow from collaborative partnerships with outside others, and look forward to combining the approaches to safeguard Pulu, as Goemulgal have for thousands of years.

The Plan combines the results of community consultation and planning with current information on the cultural and natural heritage values of the islet from Indigenous and non-Indigenous perspectives, to present a way forward for Goemulgal to continue to protect and manage this special place, while always being respectful of Goemulgal Elders, and the cultural lore, traditions and practices they pass on to future generations.

GOEMULGAW VALUES - CULTURAL SIGNIFICANCE

The sacred island of Pulu, associated as it was with initiation and death ceremonies and with some of the exploits of Kwoiam, contained no more sacred spot than the cave of Augudalkula. No woman might approach the place; its custody was entrusted to the oldest and most influential men of Mabuiag, the *tumaiawai-mabaegal*, that is, 'the watching men,' or watchers (Haddon and Wilkin 1904:368).

Pulu is a sacred islet and the most important cultural place of the Goemulgal. This significance centres on two key sites - the ceremonial complex (kod) and totemic skull cave (Awgadhalkula). Both sites are central to Goemulgaw clan identity and are revered across western Torres Strait. The kod with its well-preserved shrines of dugong bone mounds and bu (Australian Trumpet, Syrinx aruanus) shell arrangements and associated rock-art was where key ceremonies related to male initiations, mortuary rites, war, and turtle and dugong hunting magic were performed. Awgadhalkula contained skulls from headhunting raids and the sacred emblems of the legendary Mabuyag warrior culture-hero Kuyam. Detailed recordings of the kod by famous Cambridge anthropologist Alfred Cort Haddon in 1898 represent the most comprehensive 19th century archive of information available for an Australian Indigenous ceremonial site. Archaeological excavations suggest that the kod and the sacred status of Pulu emerged 300-400 years ago. Prior to this status change, Pulu was a place of regular visitation and camping from at least 4,000 years ago. Between 1,500 and possibly 2,500 years ago, visitors to Pulu used finely-made red-slipped pottery. This pottery was made from western Torres Strait clays and represents Indigenous Australia's first known pottery tradition. Continuing cultural restrictions on use of Pulu by the Goemulgal has ensured preservation of the islet's unique cultural places and associated terrestrial and marine environments. The islet also has a number of burial sites, which Goemulgal wish to see protected and respected.

Pulu is also an important storyplace. Some of the feats of Kuyam took place there, and it also features in the well-known stories of 'Wameal / The Stone that Fell from the Sky [Menguyzi Kula]', 'Kamutnab' and 'Uga'. Each of these four stories has material manifestations, in the form of rocks and boulders viewed as being created by or evidence of the actions of the various story beings (see Haddon 1904b; Lawrie 1972; McNiven *et al.* in press).

To date, cultural heritage research on Pulu has focused on archaeological excavation and site mapping at three important places: the *kod* precinct; Mask Cave; and Tigershark Rockshelter (Baidamau Mudh) (McNiven 2006; McNiven *et al.* 2002, 2006, 2008, in press). A recent preliminary survey, undertaken in November 2008, identified fifteen new sites across other parts of the islet, including burials, rock-art, middens, artefact scatters (including post-contact materials), and a stone cairn. An additional rock-art site was also discovered during an assessment of the natural values of the islet in April 2009. This demonstrates the diversity of cultural heritage site types to be found on Pulu, and indicates that much remains to be learned about its cultural values (Hitchcock and McNiven 2009).



Plate 5. Recording a rock-art site on the south-eastern side of Pulu, 28 November 2008 (Photo: lan McNiven).

FLORA AND FAUNA

At present, little Western scientific knowledge exists about the natural heritage values of Pulu. However, Goemulgal possess detailed traditional ecological knowledge of the islet. Recent preliminary surveys and community consultations have expanded our knowledge. The mammals *ap* (Coastal Sheathtail Bat, *Taphozous australis*), *sapur* (Black Flying-fox, *Pteropus alecto*) and *makas* (Grassland Melomys, *Melomys burtoni*) occur there, as well as a range of reptile species, including pythons, goannas and skinks. The avifauna list for Mabuyag, which previously stood at 24 species (Draffan *et al.* 1983), has been increased by 50 species, to 74, as a result of field research in 2008-2009; 25 of these species were identified on Pulu itself (see Appendix 3; Watson 2009). Furthermore, community members state that a considerable number of other species occur on the islands.

The vegetation of Pulu has recently been mapped, through interpretation of aerial photography in light of field surveys on Mabuyag (Stanton *et al.* 2008). Additional data has been generated as a result of a 2009 survey on Pulu. Though small, Pulu is home to a number of different vegetation communities, including mangroves, *thag*, and open grassland, *dhoey* (see Appendix 4), as well as a large number of plant species – 198 have now been recorded on the island, which is 15% of the Torres Strait region's known flora (Fell 2009).

Future studies, including further exploration of Goemulgaw traditional ecological knowledge and their system for classification of the natural world, will expand our knowledge of the islet's fauna and flora, and indeed, the biogeography of the western Torres Strait islands.



Plate 6. Vegetation among boulders in the vicinity of Baidamau Mudh (Tigershark Rockshelter), Pulu, 17 June 2008. Lewis Whap, Terrence Whap and Ian McNiven in picture (Photo: Garrick Hitchcock).



Plate 7. Roosting Coastal Sheathtail Bats (*Taphozous australis*) at Mask Cave, Pulu, 17 June 2008 (Photo: Garrick Hitchcock).



Plate 8. Skink (*Carlia* sp.) on Pulu, 17 June 2008 (Photo: Garrick Hitchcock).




Figure 3. Haddon's sketch of the Pulu kod site, 1898 (Haddon 1898:245).

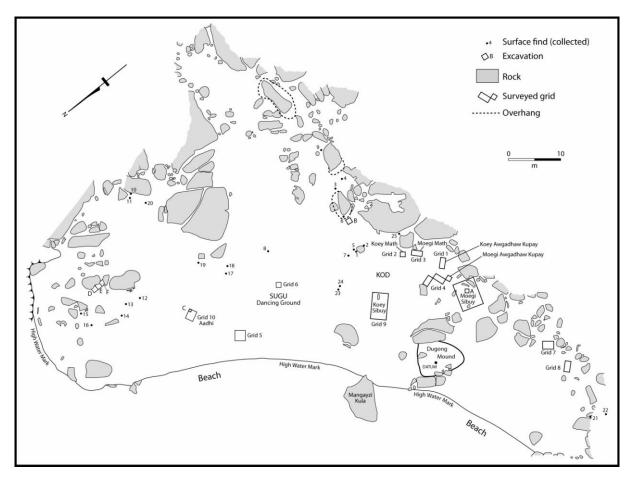


Figure 4. Detailed plan of the Pulu kod site, 2001 (McNiven et al. in press).

Part 2: The Planning Framework

IUCN CATEGORIES

The Pulu IPA will be managed in accordance with the following World Conservation Union Protected Area Management Categories (IUCN 1994). Full details of these categories can be found at Appendix 5.

IUCN Category III

Natural Monument: Protected Area managed for conservation of specific natural features.

Area containing one or more specific natural or natural/cultural feature which is of outstanding value because of its inherent rarity, representative or aesthetic qualities or cultural significance

IUCN Category V

Protected Landscape/Seascape: Protected Areas managed mainly for landscape/seascape conservation and recreation.

Area of land, with coast and seas as appropriate, where the interaction of people and nature over time has produced an area of distinct character with significant aesthetic, cultural and/or ecological value, and often with high biological diversity. Safeguarding the integrity of this traditional interaction is vital to the protection, maintenance and evolution of such an area.

GOVERNANCE

The Pulu IPA Committee comprises six members: one member from the local Mabuyag cultural heritage body (the Goemulgau Kod), one member from the Registered Native Title Body Corporate (the Goemulgaw (Torres Strait Islanders) Corporation RNTBC) and one representative from each of the major totemic clan districts on Mabuyag: Panai/Dabangai, Goemu, Maidh and Wagadagam/Mui.

The committee will be set up under the constitution of the Goemulgaw RNTBC. This will require the rules of the RNTBC to be changed at its next Annual General Meeting.

RANGERS

The TSRA has recently been successful in an application under the Commonwealth Government's Caring for Our Country initiative, to deliver a Torres Strait Indigenous Ranger Program across the region (TSRA 2009:1-2). The Mabuygiw Ranger program was officially launched on 18 May 2009, and three rangers – a Senior Ranger and two Rangers – are currently employed, with funding for five years (Anonymous 2009).

The Mabuygiw Rangers, working under the direction of the IPA Committee, are best placed to deliver many of the recommended activities in this Plan of Management. The five year funding and planning cycle of the ranger program dovetails with the scope of work in this document, which identifies activities according to three priority levels, to be actioned within a five year period:

- ☐ Immediate Priority Actions 12-18 months;
- ☐ High Priority Actions within the next three years;
- ☐ Moderate Priority Actions within the next five years.




Plate 9. Iona Mooka and John Bani participating in excavations of Baidamau Mudh (Tigershark Rockshelter), Pulu, 1999 (Photo: Ian McNiven).

EXISTING AND POTENTIAL PARTNERS

Managing the IPA will require funding from, and partnerships with, a range of government and non-government agencies. A number of these are listed below.

Goemulgaw RNTBC	Representation of Traditional Owners; framework for IPA Committee rules and governance structure
Goemulgal Elders	Education about customary protocols; assistance formulating Goemulgaw Research Protocols
Goemulgau Kod Association	Local cultural heritage research activities
Mabuygiw Rangers	Implementation of IPA activities
TSRA	Funding under the Heritage, Culture and Environment subprogram
LSMU, TSRA	Support for ranger program and Dugong and Turtle Management Plan
NTO, TSRA	Support for Goemulgaw RNTBC
MTSRF	Research funding
NAILSMA	Support for land and sea management initiatives
AIATSIS	Cultural heritage funding
Cultural Heritage Coordination Unit, DERM	Site recording training for Rangers (including GPS); cultural heritage funding
DEWHA	Indigenous Heritage Program (funding)
EPA	Environmental management advice and assistance.
NRM Caring for Our Country initiative	Community Coastcare funding
Programme for Australian Indigenous Archaeology, School of Geography and Environmental Science, Monash University	Ongoing collaborative cultural heritage research
Cambridge University, England	Repository of cultural artefacts and archival material
Natural History Museum, London, England	Repository of human remains from Pulu

RELATIONSHIP TO OTHER DOCUMENTS AND STRATEGIES

Other relevant documents and strategies include:

IUCN Guidelines for Protected Area Management Categories III and V (see Appendix 5 for full details)
The National Reserve System
Indigenous Heritage Program, DEWHA
Caring for Our Country
Working on Country
Mabuygiw Ranger Program
TSRA Land and Sea Management Strategy (TSRA 2005)
Draft Mabuyag Dugong and Turtle Management Plan (TSRA 2008)
Pulu Culture Site Mapping Project (McNiven et al. 2002)
Warul Kawa IPA

Part 3: Management Issues and Activities

VISITATION MANAGEMENT

Currently, people from Mabuyag utilise the waters around Pulu to fish and dive for *kayar* (Tropical Rock Lobster, *Panilurus ornatus*). They also make trips to the island to harvest *ubar* (Wongai fruit, *Mimusops kaukii*). Visits by non-local peoples are rare, with landings by mariners from beyond Torres Strait a once in a decade event. However, with more infrastructure developments and the presence of associated contractors, immigration of peoples from mainland Australia, and illegal fishers from Indonesia, inappropriate and potentially damaging visitation to Pulu may increase.

Unsanctioned and unguided visitation to the *kod* ceremonial complex can jeopardise the spiritual significance of the site and potentially damage fragile features such as *bu* shells via treadage (McNiven *et al.* 2002:75). The Goemulgaw wish to continue their management policy of limiting visitation to the islet to small parties, accompanied by senior members of the community. Such guidance will ensure that appropriate behaviour is maintained and that inadvertent visitation does not take place to exceptional sites such as Awgadhalkula.

At no time is it appropriate for non-Goemulgal to visit Pulu without the consent of the Mabuyag community. Visitation by outsiders must take place under the guidance of senior Goemulgal. Research activities undertaken by outsiders must be collaborative, and comply with Goemulgaw Research Protocols (to be finalised). The progress and results of such investigations must be made available to Goemulgal in appropriate formats (e.g. plain English reports, posters etc.)

In order to manage visitation to this sacred islet, the Pulu IPA Committee have decided to zone the islet into two categories, Red and Yellow.

Red Zone:

Visits to red zone areas require permission from Elders, through the IPA Committee. At present, four important traditional cultural places and significant archaeological sites have been designated red zone areas:

Kod precinct. The kod precinct includes the kod proper (taking in the sacred bu shell shrines and clan fireplaces, and the dugong bone mounds Koey Sibuy and Moegi Sibuy), sugu (dancing ground) and surrounding rock art sites. One of the paintings is the only known rock art site in Australia showing a man playing a drum. The kod is underlain by an old village site (midden) dating back to 1400 years ago (McNiven et al. in press).

Awgadhalkula. This cave site is the most sacred place of the Goemulgal. It was where the sacred emblems of the warrior culture hero Kuyam were kept and where skulls taken in headhunting raids were stored in sacred totemic baskets signifying the two moieties of the Goemulgal. The site is associated with two large bu shell arrangements. Haddon and Wilkin (1904:368) reported that the "custody" of Awgadhalkula "was entrusted to the oldest and most influential men of Mabuiag, the tumaiawai-mabaegal, that is, 'the watching men', or watchers'".

Tigershark Rockshelter. This site with midden deposit and rock-art commenced 1,400 years ago and stopped being used 500 years ago. It was a place of regular camping during the period prior to Pulu being transformed into a sacred landscape with restricted access in the 17th century AD (McNiven *et al.* 2008).

Mask Cave. This cave site was used between 1,500 and nearly 4,000 years ago and contains the earliest evidence of human use of Pulu. It is also one of the oldest archaeological sites in Torres Strait showing marine specialisation in terms of turtle hunting and reef fishing. Most significantly, the site revealed locally made red-slipped pottery dating back to 1700 and possibly 2,500 years ago. This the first evidence for pre-contact pottery manufacture by Indigenous Australians (McNiven 2006; McNiven et al. 2006).

Yellow Zone:

Beaches (*bau*) and the intertidal area (including mangroves, *thag*) surrounding Pulu have been identified as areas that may be visited by Goemulgal without special permission from community Elders.

Zoning of additional areas of Pulu awaits the conduct of more comprehensive surveys of its cultural and natural values.

General Visitation Protocols

Goemulgal have developed a series of protocols, in keeping with their long-standing tradit of managing visitation:		
	Visits to the interior of the island must be sanctioned by Elders. Appropriate Goemulgal (as identified by the IPA Committee) should announce their visit to ancestors/spirits upon their arrival and introduce their guest/s.	
	No rubbish is to be left on Pulu.	
	No alcohol or drugs are allowed on Pulu.	
	Women may not approach or visit Awgadhalkula, in keeping with tradition.	
	Sharp objects (e.g. knives, fishing spears) are not to be taken near Awgadhalkula, in keeping with tradition.	
	Neither plants nor wood are to be collected from Pulu, unless permission has been granted by IPA Committee, and no plants or trees (including mangroves) are to be damaged.	
	No animals (e.g. dogs) are to be brought onto Pulu.	
	No butchering of dugong or turtle is to take place on Pulu.	
	The presence of any outsiders (i.e. non-Goemulgal) on Pulu is to be reported to the IPA Committee, who will advise the Rangers.	
	Rubbish (e.g. flotsam and jetsam) is rare on Pulu, on account of the nature of the local tides. However, any such rubbish should be reported to the IPA Committee, who will advise the Rangers.	
	Any weeds, pigs, dogs or other pests seen on Pulu are to be reported to the Rangers, through the IPA Committee.	
Imme	ediate Priority Actions – 12 to 18 months	
	Creation of a brochure detailing the cultural significance of Pulu and visitation protocols. Brochure should be trilingual (Kala Lagaw Ya, Torres Strait Creole and English) and will be distributed amongst the Goemulgal and nearby communities (e.g. Badu);	
	Development of a website for the Goemulgaw RNTBC that includes promotion of the Pulu IPA and details its cultural significance and visitation protocols (in Kala Lagaw	

Ya, Torres Strait Creole and English).

High Priority Actions - within the next three years

☐ Erection of signage on Pulu (e.g. at the *kod* site) and on the waterfront at Bau village on Mabuyag, detailing the cultural significance of Pulu and visitation protocols. Signs should be trilingual (Kala Lagaw Ya, Torres Strait Creole and English).

Moderate Priority Actions – within the next five years

□ Continue to monitor visitation to the islet.



Plate 10. Mumuguw Buth (Mumuguw Beach), with the balancing rock Zeibu visible at its northern end, 19 June 2008 (Photo: Garrick Hitchcock).

FIRE MANAGEMENT

Fire management has two principle concerns – conserving the spiritual significance of the islet and preserving the fabric of cultural sites. In terms of spiritual significance, Haddon and Wilkin (1904:370) were informed by senior Goemulgal in 1898 that:

If a bush fire arose at Pulu the men always stamped it out with their feet, and not as they usually did by beating it out with branches – as the leaves on the trees signified the people of Mabuiag, and if the leaves were burnt a number of men would be killed in the next fight.

Fires have been recorded as a major destructive process impacting *bu* shell arrangements at the *kod* (McNiven *et al.* 2001:74).

General Fire Protocols

	Under normal circumstances, people are not permitted to light fires on Pulu. This is in accordance with traditional belief and management, which holds that the leaves of the trees on the islet represent the people of Mabuyag.	
	Fires can only be lit with the permission of Elders, through the IPA Committee.	
	Any fires or evidence of recent fires on Pulu should be reported to the IPA Committee, who will advise the Mabuygiw Rangers.	
Immediate Priority Actions – 12 to 18 months		
	Develop fire response action plan for Pulu, in association with the Mabuygiw Rangers. This plan should complement the Mabuyag fire management plan (refer local SES unit);	
	Inclusion of fire management protocols within visitation brochure and signage;	
	Ground-truth existing map of vegetation communities on Pulu to allow modelling of	

potential impact of fires on local floral and faunal values. This work must comply with

High Priority Actions – within the next three years

Goemulgaw Research Protocols (to be finalised).

☐ Continue to monitor fire impact to islet.

Moderate Priority Actions – within the next five years

☐ Continue to monitor fire impact to islet.

CULTURAL HERITAGE

Goemulgal wish to continue to protect the cultural values and associated culturally significant sites on Pulu. Sea level rise, bushfires, pest species (e.g. rubbing of rock art, and treadage of artefacts by pigs), and termite mounds (covering/damaging rock art) are all potential threats to the cultural heritage of this sacred islet, which need to be monitored and responded to. The community also wishes to learn more about the cultural heritage and history of Pulu and surrounding islets, through collaborative site surveys and archaeological excavations. This work must comply with Goemulgaw Research Protocols (to be finalised).

The Pulu Culture Site Mapping Project (McNiven et al. 2002) contained detailed information on the cultural heritage of some - but by no means all - of the islet, and includes recommendations for ongoing conservation and management.

Immediate Priority Actions - 12 to 18 months

	Culture site surveys of Pulu, to produce comprehensive inventory of cultural sites and their cultural significance values and conservation needs, and to allow completion of visitation zonation of islet;
	Arrange detailed topographic mapping (e.g. one metre contour intervals) in conjunction with existing aerial photography, and development of GIS layers for Pulu and other nearby islets to assist with management of cultural and natural values;
	Assessment of need for pest control measures (wire mesh covering) at Tigershark Rockshelter, including replacement of current material with stainless steel mesh;
	Nomination of Pulu to the National Heritage List.
jh	Priority Actions – within the next three years
	Analysis of potential impacts on cultural heritage of processes associated with climate

Hig

	ange, in particular storm surge events and sea level rise linked to global warming
_	
An	nalysis to begin with monitoring of erosion at kod.
п О	ulture site surveys at Widul and other nearby islate including assessment of their

- ☐ Culture site surveys at Widul and other nearby islets, including assessment of their cultural heritage significance and conservation needs;
- ☐ Site recording training for Mabuygiw Rangers.

Moderate Priority Actions – within the next five years

□ Development of protocols for culturally appropriate storage and handling of *kod* and Awgadhalkula items in Australian and overseas museums and universities. Development process to include trip to England by IPA Committee representatives to establish status of items and negotiate protocols with museum staff.

□ Develop new and continue to foster existing relationships with Australian and international institutions holding Goemulgaw cultural material (e.g. Monash University, Melbourne, and Cambridge University and the Natural History Museum, England).




Plate 11. Terrence Whap standing beside Menguyzi Kula, 17 June 2008 (Photo: Garrick Hitchcock).




Plate 12. The *kod* site with Koey Sibuy dugong bone mound and people standing next to sacred clan fireplaces. Photographed by Haddon in 1898.



Plate 13. Thomas Mene, Aaron Whap and Matthew Paipai mapping Koey Awgadhaw Kupay *bu* shell arrangement at the Pulu *kod*, 2001. Koey Sibuy dugong bone mound located immediately left of tripod (Photo: lan McNiven).

TERRESTRIAL AND MARINE ENVIRONMENT

There is a need for greater understanding about the natural values of Pulu and surrounding islets, as well as near- and off-shore reefs and sea grass beds. It is also important that information on terrestrial and marine biodiversity is obtained for adjacent islets and waters as a baseline for potential expansion of the Pulu IPA in the future. Such surveys need to be undertaken as collaborative research with the Goemulgal and to include study of Goemulgaw traditional ecological knowledge and ethnotaxonomy. All mapping and assessment work must comply with Goemulgaw Research Protocols (to be finalised) and must be approved by the Goemulgaw RNTBC and the Pulu IPA Committee, and involve the Mabuygiw Rangers. The progress and results of all research must be distributed in an appropriate form to Goemulgal (e.g. plain English reports, posters etc.).

Imme	Immediate Priority Actions – 12 to 18 months		
	Terrestrial faunal and floral surveys of Pulu;		
	Survey of Pulu for weeds, pest species and marine debris;		
	Incorporate Mabuyag Dugong and Turtle Management Plan (TSRA 2008) into IPA activities;		
	Arrange for detailed beach and reef flat mapping as a basis for modelling the potential impacts of projected sea level rise from global warming on cultural and natural values.		
High	Priority Actions – within the next three years		
	Terrestrial faunal and floral surveys of Widul and adjacent islets;		
	Develop and implement management strategies for weeds, pest species and marine debris.		
	Marine environment surveys of the waters surrounding Pulu and adjacent islets as baseline to monitor potential impacts of projected sea level rise.		

Moderate Priority Actions – within the next five years

□ Continue to monitor the environment of Pulu and surrounding islets and seas.

INTERPRETATION AND EDUCATION

The Goemulgal want to continue to pass on their knowledge of Pulu, and its special management requirements, to future generations of their people. They also want to share information about this sacred place with others, on their own terms, guarding that which is sacred. As such, the IPA Committee will work with the Mabuygiw Rangers to develop an Awareness Strategy for Pulu IPA to provide culturally appropriate interpretative and educational outcomes for Goemulgal and non-Goemulgal alike.

Imme	Immediate Priority Actions – 12 to 18 months		
	Induction for Mabuygiw Rangers – Pulu IPA and associated ranger activities;		
	Rangers to give talks to school students at Tagai State College (Mabuiag Island Campus) outlining the IPA management plan and activities;		
	Develop program of school student excursions to Pulu;		
	Rangers and the IPA Committee to give regular presentations to the Mabuyag community outlining the IPA management plan, priorities and activities;		
High Priority Actions – within the next three years			
	Interpretive, trilingual signage at <i>kod</i> (Kala Lagaw Ya, Torres Strait Creole and English);		
	Signage in Bahasa Indonesia, advising illegal fishermen they are trespassing;		
	Development of management protocols booklet (trilingual) for Mabuyag community and western Torres Strait communities;		
	Foster school student education/participation in research programs;		
Moderate Priority Actions – within the next five years			
	Development of a DVD of Pulu IPA to showcase and promote its cultural and natural		

values, its management activities, and the Mabuygiw Ranger program.

CAPACITY BUILDING

The declaration of the Pulu IPA and the beginning of the Mabuygiw Ranger program will provide Goemulgal with new opportunities to develop skills and knowledge to enable them to continue to monitor and manage their sacred islet, and indeed all of the Goemulgaw lands and seas. Wherever possible, the rangers and IPA Committee will work to establish partnerships with other agencies to access relevant funding and training opportunities.

Imme	Immediate Priority Actions – 12 to 18 months		
	Training for IPA Committee and Mabuygiw Rangers;		
	Establish relationships with key partners;		
	Seek funding for identified cultural heritage and biodiversity studies and management schemes;		
	Attend National Indigenous Land and Sea Management Conference;		
	Establish an IPA office on Mabuyag.		
High	Priority Actions – within the next three years		
	Relevant training for Mabuygiw Rangers (e.g. culture heritage site recording, GPS, coxswain etc.);		
	Establish additional relationships with relevant agencies;		
	Develop and implement program of visitation to other IPAs in Australia;		
	Establish architect-designed, culturally and environmentally appropriate ranger outstation (shelter, solar power, water tank and catchment) on Pulu;		
	Identify and acquire relevant equipment for IPA Committee and Mabuygiw Rangers.		
Mode	erate Priority Actions – within the next five years		
	Continue to engage with key partners;		
	Ongoing networking with other IPA programs in Australia.		

REFERENCES AND BIBLIOGRAPHY

- Anonymous. 2009. Mabuiag ranger program launched during Governor's visit. *Torres News* No. 864, 27 May 2 June, p. 11.
- Brady, L.M. 2005. Painting patterns: Torres Strait Region rock-art, NE Australia. Unpublished PhD thesis, School of Geography and Environmental Science, Monash University.
- Commonwealth of Australia 2007. *Growing Up Strong: The First 10 Years of Indigenous Protected Areas in Australia*. Canberra: Department of Environment and Water Resources.
- Cordell, J. and Fitzpatrick, J. 1987. Torres Strait: cultural identity and the sea. *Cultural Survival Quarterly* 11(2): 15-17.
- Department of the Environment, Water, Heritage and the Arts. 2008. Indigenous Protected Area Program. http://www.environment.gov.au/indigenous/ipa/index.html
- Fell, D.G. 2009. Vegetation and Fauna of the Pulu Indigenous Protected Area, Torres Strait. Report to Arafura Consulting. D.J. and R.P. Fell Flora Surveys. June 2009.
- Gilligan, B. 2006. *The Indigenous Protected Areas Programme: 2006 Evaluation*. Canberra: Department of the Environment and Heritage.
- Haddon, A.C. 1898. Private journal of 1898 expedition to Torres Strait. Envelope 1030. Cambridge: Cambridge University Library.
- Haddon, A.C. 1901. Headhunters, Black, White, and Brown. London: Methuen.
- Haddon, A.C. 1904a. Introduction. Pp. 1-8 in Reports of the Cambridge Anthropological Expedition to Torres Straits. Volume 5: Sociology, Magic and Religion of the Western Islanders. Cambridge: Cambridge University Press.
- Haddon, A.C. 1904b. Folk-tales. Pp. 9-120 in Reports of the Cambridge Anthropological Expedition to Torres Straits. Volume 5: Sociology, Magic and Religion of the Western Islanders. Cambridge: Cambridge University Press.
- Haddon, A.C. and Wilkin, A. 1904. Hero cults: The cult of Kwoiam. Pp. 367-373 in Reports of the Cambridge Anthropological Expedition to Torres Straits, Volume 5: Sociology, Magic and Religion of the Western Islanders. Cambridge: Cambridge University Press.
- Hitchcock, G. and McNiven, I.J. 2009. Results of a preliminary cultural heritage survey of the Pulu Indigenous Protected Area, Torres Strait. Melbourne: Arafura Consulting. June 2009.
- IUCN. 1994. Guidelines for Protected Areas Management Categories. Cambridge, UK and Gland, Switzerland: IUCN.

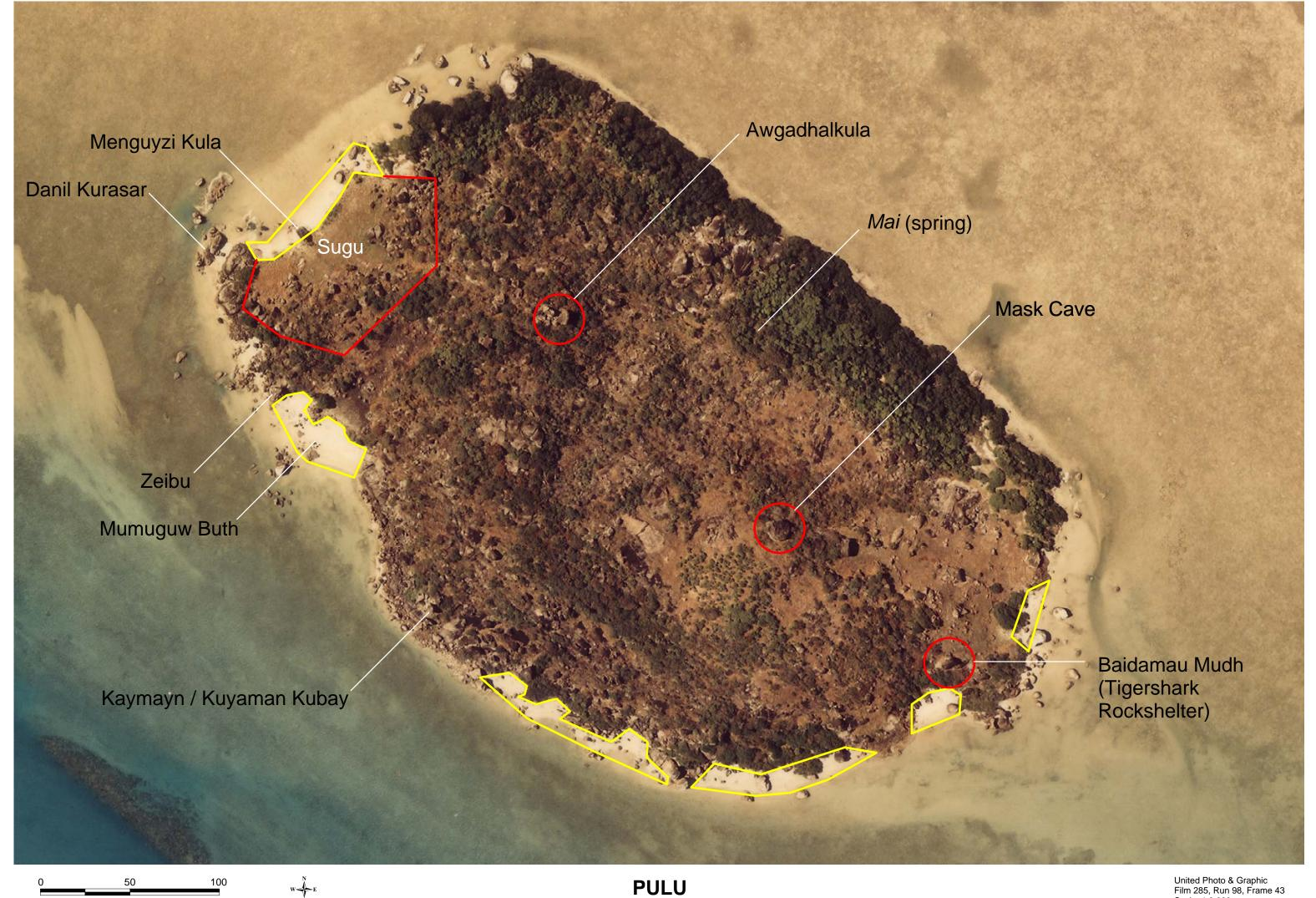
- Lawrie, M. 1972. *Myths and Legends of Torres Strait*. St Lucia: University of Queensland Press.
- McNiven, I. 2006. Mask Cave: 4000 Years of History on Pulu. Report to the Mabuyag community, Zenadh Kes. Cultural Heritage Report Series 23, Programme for Australian Indigenous Archaeology, School of Geography & Environmental Science, Monash University, Clayton.
- McNiven, I.J., David, B., Goemulgau Kod and Fitzpatrick, J. In press. The Great *Kod* of Pulu: Mutual Historical Emergence of Ceremonial Sites and Social Groups in Torres Strait, NE Australia. *Cambridge Archaeological Journal* 19(3)
- McNiven, I.J., Crouch, J., Weisler, M., Kemp, N., Clayton Martínez, L., Stanisic, J., Orr, M., Brady, M., Hocknull, S. and Boles, W. 2008. Tigershark Rockshelter (Baidamau Mudh): Seascape and Settlement Reconfigurations on the Sacred Islet of Pulu, Western Zenadh Kes (Torres Strait). *Australian Archaeology* 66:15-32.
- McNiven, I.J., Dickinson, W.R., David, B., Weisler, M., Von Gnielinski, F., Carter, M., and Zoppi, U. 2006. Mask Cave: red-slipped pottery and the Australian-Papuan settlement of Zenadh Kes (Torres Strait). *Archaeology in Oceania* 41(2):49-81.
- McNiven, I.J. and Quinnell, M. (eds) 2004. *Torres Strait Archaeology and Material Culture. Memoirs of the Queensland Museum, Cultural Heritage Series* 3(1). Brisbane:

 Queensland Museum.
- McNiven, I.J., Fitzpatrick, J. and David, B. 2002. Pulu Culture Site Mapping Project (Torres Strait). Report to Environment Australia, Canberra.
- Nietschmann, B. 1977. The wind caller. Natural History 86(3): 10-16.
- Nietschmann, B. and Nietschmann, J. 1977. Eight Decades on an Island: Social and Ecological Relationships in the Torres Strait. Seminar paper presented to Department of Human Geography, Research School of Pacific Studies, The Australian National University, 22 August 1977.
- Nietschmann, B. and Nietschmann, J. 1981. Good Dugong, Bad Dugong; Good Turtle, Bad Turtle. *Natural History* 90(5): 54-63, 86-87.
- Nietschmann, B. 1984. Hunting and Ecology of Dugongs and Green Turtles, Torres Strait, Australia. *National Geographic Society Research Reports* 17: 625-651.
- Nietschmann, B. 1989. Traditional sea territories, resources and rights in Torres Strait. Pp. 60-93 in Cordell, J. (ed.), *A Sea of Small Boats*. Cambridge, Massachusetts: Cultural Survival Inc.
- Stanton, D.J., Fell, D.G. and Gooding, D.O. 2008. Vegetation Communities and Regional Ecosystems of the Torres Strait Islands: An Accompaniment to Land Zone, Vegetation Community and Regional Ecosystem Maps. Draft Report to TSRA LSMU, 1 March.

- Teske, T. 1986. *Mabuiag: Island of Torres Strait.* Queensland: Far Northern Schools Development Unit.
- Thomas, O. 1885. Account of a collection of skulls from Torres Straits. *Journal of the Anthropological Institute of Great Britain and Ireland* 14: 328-343.
- TSRA. 2008. Draft Mabuyag Dugong and Turtle Management Plan. Thursday Island: LSMU, TSRA.
- TSRA. 2005. Land and Sea Management Plan. November 2005. Thursday Island: LSMU, TSRA.

 http://www.tsra.gov.au/media/22042/torres%20strait%20land_sea_mgt%20strategy%20(final%20edit)%20060106.pdf
- TSRA. 2009. Torres Strait: Caring for Our Country. TSRA News 99, February, pp. 1-2.
- Watson, J.J. 2009. Terrestrial Vertebrate Fauna of the Pulu Indigenous Protected Area, Torres Strait. Report to Arafura Consulting. June 2009.

APPENDIX 1: MAP OF PULU – PLACES, CULTURE SITES, ZONING





APPENDIX 2: CONTACT DETAILS FOR THE PULU IPA COMMITTEE

C/- Goemulgaw (Torres Strait Islanders) Corporation RNTBC Mabuiag Island
Via Thursday Island
QLD 4875

Tel: 07 4069 4184

APPENDIX 3: FAUNA OCCURRING ON PULU, OR TO LIKELY TO OCCUR THERE

Mammals

Scientific Name	Common Name	Kala Lagaw Ya Name	Reason for Inclusion / Notes			
Pteropidae						
Pteropus alecto	Black Flying-fox	Sapur	Heard at Pulu, June 2008; QM identification of photograph by Watson, Mabuyag, April 2009			
Emballonuridae						
Taphozous australis	Taphozous australis Coastal Sheathtail Bat Ap		QM identification of photograph by Hitchcock, Pulu, June 2008			
Muridae						
Melomys burtoni	Grassland Melomys	Makas	Community information; McNiven pers. obs. 2001 (<i>Kod</i> Precinct); collection at Mabuyag, April 2009; presence of remains of <i>Melomys</i> cf. <i>capensis</i> in archaeological deposits at Tigershark Rockshelter (McNiven <i>et al.</i> 2008:25)			

Amphibians and Reptiles

Scientific Name	Common Name	Kala Lagaw Ya Name	Reason for Inclusion / Notes
AMPHIBIANS		·	
Hylidae			
Litoria caerulea	Green Tree Frog	Kutube or Kut for short [general name for all frogs]	Collection at Mabuyag, April 2009
Myobatrachidae			
Platyplectrum ornatus	Ornate Burrowing Frog	Kutube or Kut for short [general name for all frogs]	Collection at Mabuyag, November 2008 and April 2009
REPTILES			
Agamidae			
Diporiphora bilineata	Two-lined Dragon	Walek	Community information
Colubridae	·	·	
<i>Dendrelaphis</i> sp.	Tree Snake	Tabu	Community information; presence of remains of a tree (colubrid) or venomous (elapid) snake (not a python) in archaeological deposits at Tigershark Rockshelter (McNiven <i>et al.</i> 2008:25); tree snake (unknown species) observed on Mabuyag, April 2009
Crocodylidae		·	
Crocodylus porosus	Saltwater Crocodile	Koedal	Community information; Hitchcock pers. obs. 2008 [Mabuyag]
Gekkonidae			
Gehyra sp.	Gecko	Sis or Teybak	Collection at Pulu and Mabuyag, April 2009
Hemidactylus frenatus	dactylus frenatus Asian House Gecko Sis or Teybak Hemidactylus sp.); co		AM records for Mabuyag (48571-2, as Hemidactylus sp.); collection at Mabuyag, April 2009
Pygopodidae			

Scientific Name	Common Name	Kala Lagaw Ya Name	Reason for Inclusion / Notes			
Lialis burtonis	Burton's Snake-lizard	Su	QM identification of photograph taken by Hitchcock at Pulu, November 2008			
Pythonidae						
Antaresia maculosa	Spotted Python	Tabu [general name for snakes, specific name for pythons]	Watson, pers. obs. [Mabuyag], May 2009.			
Morelia amethistina	Scrub Python	Tabu [general name for snakes, specific name for pythons]	Watson, pers. obs. [Mabuyag], May 2009.			
Scincidae						
Carlia longipes	Skink	Moegay	Collection at Pulu and Mabuyag, April 2009			
Cryptoblepharus litoralis	Skink	?	Collection at Pulu, April 2009			
Cryptoblepharus virgatus	Wall Skink	?	AM records for Mabuyag (R48464-7); collection at Mabuyag and Pulu, April 2009			
Ctenotus spaldingi	Spalding's Ctenotus	Ziziruk	Collection at Mabuyag, April 2009			
Egernia frerei	Major Skink	?	QM identification of photograph by Hitchcock, Redfruit Island, April 2009			
Emoia longicauda	Scrub Whiptail Skink	?	QM identification of photograph by Fell, Mabuyag, 2008			
Eugongylyus rufescens		?	Collection at Mabuyag by Watson, May 2009			
Lygisaurus macfarlani	MacFarlane's Skink	Moegay	AM record for Mabuyag (R48562); collection at Pulu, April 2009			
Typhlopidae						
Ramphotyphlops leucoproctus	Blind Snake	?	Collection at Mabuyag by Watson, May 2009			
Varanidae						
Varanus indicus	Mangrove Monitor	Karum	Community information			
Varanus panoptes	anus panoptes Yellow-spotted Monitor Karum		QM Identification of photograph taken by Hitchcock, Mabuyag, June 2008			
Varanus scalaris	Spotted Tree Monitor	Thamay	AM record for Mabuyag (R48581); QM identification of photograph by McNiven, Pulu, April 2009			

Birds

Scientific Name	Common Name	Kala Lagaw Ya Name	Reason for Inclusion / Notes		
Accipitridae		•			
Elanus axillaris	Black-shouldered Kite	?	Recorded during 2008-09 surveys, Mabuyag		
Accipiter fasciatus	Brown Goshawk	?	Recorded during 2008-09 surveys, Mabuyag		
Haliaeetus leucogaster	White-bellied Sea-Eagle	Ngagalaig	Recorded during 2008-09 surveys, Mabuyag and Pulu		
Anatidae					
Anas superciliosa	Pacific Black Duck	Ad [general name for ducks]	Draffan <i>et al.</i> 1983; recorded during 2008- 09 surveys, Mabuyag		
Apodidae					
Apus pacificus	Fork-tailed Swift	Dhumaw kuma?	Recorded during 2008-09 surveys, Mabuyag		
Ardeidae					
Ardea ibis	Cattle Egret	Karbai?	Recorded during 2008-09 surveys, Mabuyag		
Ardea modesta	Eastern Great Egret	Karbai?	Recorded during 2008-09 surveys, Mabuyag		
Egretta sacra	Eastern Reef Egret	Kunai (black phase); Karbai (white phase)	Draffan <i>et al.</i> 1983; recorded during 2008- 09 surveys, Mabuyag and Pulu		
Ardea intermedia	Intermediate Egret	Karbai?	Recorded during 2008-09 surveys, Mabuyag		
Nycticorax caledonicus Nankeen Night-heron		Gawt?	Recorded during 2008-09 surveys, Mabuyag		
Egretta picata	Pied Heron	Kiapit	Draffan <i>et al.</i> 1983; recorded during 2008-09 surveys, Mabuyag		
Butorides striata Striated Heron		?	Recorded during 2008-09 surveys, Mabuyag and Pulu		

Artamidae			
Artamus leucorynchus	White-breasted Woodswallow	Poesey	Draffan <i>et al.</i> 1983; recorded during 2008 09 surveys, Mabuyag and Pulu
Burhinidae			Too burreys, massayag and r and
Esacus magnirostris	Beach Stone-curlew	?	Recorded during 2008-09 surveys, Mabuyag and Pulu
Campephagide			
Coracina novaehollandiae	Black-faced Cuckoo-shrike	?	Recorded during 2008-09 surveys, Mabuyag
Charadriidae			
Charadrius leschenaultii	Greater Sand Plover	?	Recorded during 2008-09 surveys, Mabuyag
Charadrius mongolus	Lesser Sand Plover	?	Draffan <i>et al.</i> 1983; recorded during 2008 09 surveys, Mabuyag and Pulu
Vanellus miles	Masked Lapwing	Kerkere	Draffan <i>et al.</i> 1983; recorded during 2008 09 surveys, Mabuyag
Pluvialis fulva	Pacific Golden Plover	?	Draffan <i>et al.</i> 1983; recorded during 2008 09 surveys, Mabuyag
Cisticolidae			
Cisticola exilis	Golden-headed Cisticola	?	Draffan <i>et al.</i> 1983; recorded during 2008 09 surveys, Mabuyag and Pulu
Columbidae			
Geopelia humeralis	Bar-shouldered Dove	Kuduluk	Draffan <i>et al.</i> 1983; recorded during 2008- 09 surveys, Mabuyag and Pulu
Ducula bicolor	Pied-imperial Pigeon	Goeynaw	Draffan et al. 1983
Ptilinopus regina Rose-crowned Fruit-Dove		?	Recorded during 2008-09 surveys, Mabuyag
Coraciidae			
Eurystomus orientalis	Dollarbird	?	Recorded during 2008-09 surveys, Mabuyag
Cuculidae			

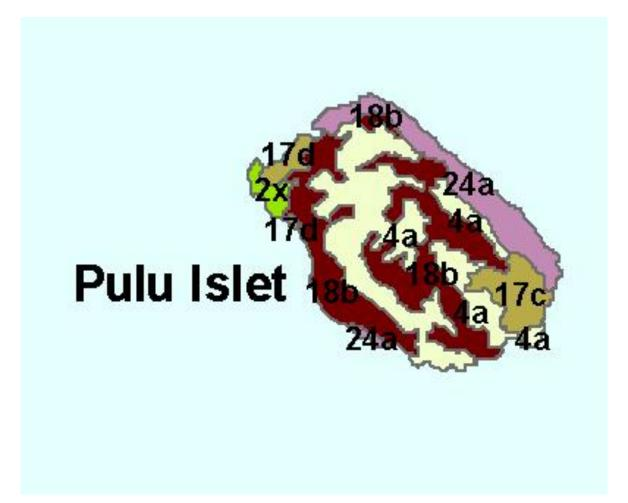
Eudynamys scolopaceus	Asian Koel	?	Draffan et al. 1983
Cacomantis variolosus Brush Cuckoo		?	Draffan et al. 1983
Urodynamys taitensis	Long-tailed Cuckoo	?	Recorded during 2008-09 surveys, Mabuyag
Dicruridae			
Dicrurus bracteatus	Spangled Drongo	San	Recorded during 2008-09 surveys, Mabuyag
Estrildidae			
Lonchura castaneothorax	Chestnut-breasted Mannikin	Baibai baimut	Draffan <i>et al.</i> 1983; recorded during 2008- 09 surveys, Mabuyag and Pulu
Eurostopodidae			
Eurostopodus mystacalis	White-throated Nightjar	Roega	Recorded during 2008-09 surveys, Mabuyag
Falconidae			
Falco longipennis	Australian Hobby	Awb	Recorded during 2008-09 surveys, Mabuyag
Frigatidae			
Fregata minor	Great Frigatebird	Waumer	Recorded during 2008-09 surveys, Mabuyag
Fregata ariel	Lesser Frigatebird	Waumer	Recorded during 2008-09 surveys, Mabuyag and Pulu
Glareolidae			
Stiltia isabella	Australian Pratincole	?	Recorded during 2008-09 surveys, Mabuyag
Halcyonidae			
Todiramphus chloris	Collared Kingfisher	?	Recorded during 2008-09 surveys, Mabuyag
Todiramphus macleayii Forest Kingfisher		?	Recorded during 2008-09 surveys, Mabuyag
Todiramphus sanctus Sacred Kingfisher		Zaikas	Draffan <i>et al.</i> 1983; recorded during 2008- 09 surveys, Mabuyag and Pulu

Hirundinidae			
Petrochelidon nigricans Tree Martin		?	Recorded during 2008-09 surveys, Mabuyag
Hirundo neoxena	Welcome Swallow	?	Recorded during 2008-09 surveys, Mabuyag
Laridae			
Sterna sumatrana	Black-naped Tern	Sara ?	Draffan <i>et al.</i> 1983; recorded during 2008- 09 surveys, Mabuyag and Pulu
Hydroprogne caspia	Caspian Tern	?	Recorded during 2008-09 surveys, Mabuyag
Anous stolidus	Common Noddy	?	Recorded during 2008-09 surveys, Mabuyag and Pulu
Thalasseus bergii	Crested Tern	Sara ?	Recorded during 2008-09 surveys, Mabuyag and Pulu
Gelochelidon nilotica	Gull-billed Tern	?	Recorded during 2008-09 surveys, Mabuyag
Chroicocephalus novaehollandiae	Silver Gull	Kekey	Draffan <i>et al.</i> 1983; recorded during 2008- 09 surveys, Mabuyag and Pulu
Childonias leucopterus	White-winged Black Tern	Sara ?	Recorded during 2008-09 surveys, Mabuyag and Pulu
Megapodiidae			
Megapodius reinwardt	Orange-footed Scrubfowl	Surka	Recorded during 2008-09 surveys, Widul; community information
Meliphagidae			
Lichmera indistincta	Brown Honeyeater	?	Recorded during 2008-09 surveys, Mabuyag and Pulu
Ramsayornis modestus	Brown-backed Honeyeater	?	Draffan <i>et al.</i> 1983; recorded during 2008- 09 surveys, Mabuyag
Meropidae			
Merops ornatus	Rainbow Bee-eater	Birubiru	Draffan <i>et al.</i> 1983; recorded during 2008- 09 surveys, Mabuyag and Pulu
Monarchidae			

Myiagra ruficollis	Broad-billed Flycatcher	?	Recorded during 2008-09 surveys, Mabuyag		
Myiagra rubecula	Leaden Flycatcher	?	Draffan <i>et al.</i> 1983; recorded during 2008- 09 surveys, Mabuyag and Pulu		
Myiagra cyanoleuca	Satin Flycatcher	?	Recorded during 2008-09 surveys, Mabuyag and Pulu		
Myiagra alecto	Shining Flycatcher	?	Draffan <i>et al.</i> 1983; recorded during 2008- 09 surveys, Mabuyag		
Nectariniidae					
Dicaeum hirundinaceum	Mistletoebird	?	Recorded during 2008-09 surveys, Mabuyag		
Nectarinia jugularis	Olive-backed Sunbird	Baimut or Mut for short	Draffan <i>et al.</i> 1983; recorded during 2008- 09 surveys, Mabuyag and Pulu		
Pachycephalidae					
Pachycephala melanura Mangrove Golden Whistler		?	Recorded during 2008-09 surveys, Mabuyag		
Passeridae					
Passer domesticus	House Sparrow	N/A [introduced species]	Recorded during 2008-09 surveys, Mabuyag		
Pelicanidae					
Pelicanus conspicillatus	Australian Pelican	Awai	Photographed by Fell, 2008, Mabuyag		
Phalacrocoracidae					
Phalacrocorax varius	Pied Cormorant	?	Recorded during 2008-09 surveys, Mabuyag		
Rallidae					
Gallirallus philippensis	Buff-banded Rail	?	QM record for Mabuyag (O.13856); recorded during 2008-09 surveys, Mabuyag		
Porphyrio porphyrio	Purple Swamphen	Milu	Recorded during 2008-09 surveys, Mabuyag		
Recurvirostridae					

Himantopus himantopus	Black-winged Stilt	?	Recorded during 2008-09 surveys, Mabuyag			
Rhipiduridae						
Rhipidura rufifrons	Rufous Fantail	?	Recorded during 2008-09 surveys, Widul			
Scolopacidae						
Tringa nebularia	Common Greenshank	Kalu?	Draffan <i>et al.</i> 1983; recorded during 2008- 09 surveys, Mabuyag and Pulu			
Tringa brevipes	Grey-tailed Tattler	?	Recorded during 2008-09 surveys, Mabuyag and Pulu			
Calidris ruficollis	Red-necked Stint	?	Draffan <i>et al.</i> 1983; Recorded during 2008-09 surveys, Mabuyag and Pulu			
Arenaria interpres	Ruddy Turnstone	?	Recorded during 2008-09 surveys, Mabuyag			
Calidris acuminata	Sharp-tailed Sandpiper	?	Recorded during 2008-09 surveys, Mabuyag			
Xenus cinereus	Terek Sandpiper	?	Recorded during 2008-09 surveys, Mabuyag			
Numenius phaeopus	Whimbrel	?	Draffan <i>et al.</i> 1983; recorded during 2008 09 surveys, Mabuyag and Pulu			
Threskiornithidae						
Threskiornis molucca	Australian White Ibis	Bukari	Recorded during 2008-09 surveys, Mabuyag			
Platalea regia	Royal Spoonbill	?	Recorded during 2008-09 surveys, Mabuyag			
Threskiornis spinicollis	Straw-necked Ibis	Bukari	Recorded during 2008-09 surveys, Mabuyag			
Timaliidae						
Zosterops citrinella	Pale White-eye	?	Recorded during 2008-09 surveys, Mabuyag			
Turnicidae						
Turnix maculosus	Red-backed Button Quail	Gururu	Recorded during 2008-09 surveys, Mabuyag			





- **2x.** Deciduous vine thicket + Cochlospermum gillivraei + Bombax ceiba var. leiocarpum + Terminalia subacroptera +Sterculia quadrifida + Psydrax reticulata + Drypetes deplanchei. Acid volcanic pavements.
- **4a.** Low *Welchidendron longivalve* +/- *Acacia polystachya* open to closed forest. Acid volcanic and granite slopes and footslopes.
- **17c.** Open to closed tussock grassland with emergent shrubs. Coastal headlands.
- **17d.** Medium to tall *Mnesithea rottboellioides* + *Heteropogon triticeus* + *Cymbopogon spp.* +/- *Imperata cylindrica* +/- *Themeda triandra* grassland. Alluvial and residual plains, coastal dunes and granite footslopes.
- **18b.** Low *Acacia brassii* +/- *Welchiodendron longivalve* +/- *Cochlospermum gillivraei* shrubland/ rock pavement complex. Acid volcanic and acid plutonic hillslopes.
- **24a.** Mangrove closed and open forest, woodland and shrubland complexes. Estuarine muds.

APPENDIX 5: IUCN GUIDELINES FOR PROTECTED AREA MANAGEMENT CATEGORIES

CATEGORY III Natural Monument: protected area managed mainly for conservation of specific natural features

Definition

Area containing one, or more, specific natural or natural/cultural feature which is of outstanding or unique value because of its inherent rarity, representative or aesthetic qualities or cultural significance.

Objectives of Management

to pro	otect or p	preserve in pe	rpetuity	specific	outstanding	g na	atural fea	itures be	cause	of
their	natural	significance,	unique	e or re	oresentation	nal	quality,	and/or	spirit	ual
conn	otations;									
to ar	extent	consistent wit	h the	foregoing	objective,	to	provide	opportui	nities	for

to an extent	consiste	ent with	the fore	egoing ob	ojective,	to	provide	opportunities	tor
research, edu	ucation, in	nterpreta	tion and	public ap	preciatio	n;			

to eliminate and thereafter prevent	exploitation	or	occupation	inimical	to	the	purpose
of designation; and							

□ to deliver to any resident population such benefits as are consistent with the other objectives of management.

Guidance for Selection

The area should contain one or more features of outstanding significance
(appropriate natural features include spectacular waterfalls, caves, craters, fossil
beds, sand dunes and marine features, along with unique or representative fauna and
flora; associated cultural features might include cave dwellings, cliff-top forts,
archaeological sites, or natural sites which have heritage significance to indigenous
peoples).

The	area	should	be	large	enough	to	protect	the	integrity	of	the	feature	and	its
imm	ediate	lv relate	d sı	urroun	dinas.									

Organizational Responsibility

Ownership and management should be by the national government or, with appropriate safeguards and controls, by another level of government, council of indigenous people, non-profit trust, corporation or, exceptionally, by a private body, provided the long-term protection of the inherent character of the area is assured before designation.

Equivalent Category in 1978 System Natural Monument / Natural Landmark

CATEGORY V Protected Landscape/Seascape: protected area managed mainly for landscape/seascape conservation and recreation

Definition

Area of land, with coast and sea as appropriate, where the interaction of people and nature over time has produced an area of distinct character with significant aesthetic, ecological and/or cultural value, and often with high biological diversity. Safeguarding the integrity of this traditional interaction is vital to the protection, maintenance and evolution of such an area.

Oh	iectives	of A	/lanac	ement
	ICCIIVCO	OII	nana.	

<i>J</i>	
	to maintain the harmonious interaction of nature and culture through the protection of landscape and/or seascape and the continuation of traditional land uses, building practices and social and cultural manifestations;
_	· · · · · · · · · · · · · · · · · · ·
	to support lifestyles and economic activities which are in harmony with nature and the
	preservation of the social and cultural fabric of the communities concerned;
	to maintain the diversity of landscape and habitat, and of associated species and
	ecosystems;
	to eliminate where necessary, and thereafter prevent, land uses and activities which
	are inappropriate in scale and/or character;
	to provide opportunities for public enjoyment through recreation and tourism
	appropriate in type and scale to the essential qualities of the areas;
	to encourage scientific and educational activities which will contribute to the long term
	well-being of resident populations and to the development of public support for the
	environmental protection of such areas; and
	to bring benefits to, and to contribute to the welfare of, the local community through
	the provision of natural products (such as forest and fisheries products) and services
	(such as clean water or income derived from sustainable forms of tourism).

Guidance for Selection

- ☐ The area should possess a landscape and/or coastal and island seascape of high scenic quality, with diverse associated habitats, flora and fauna along with manifestations of unique or traditional land-use patterns and social organisations as evidenced in human settlements and local customs, livelihoods, and beliefs.
- ☐ The area should provide opportunities for public enjoyment through recreation and tourism within its normal lifestyle and economic activities.

Organizational Responsibility

The area may be owned by a public authority, but is more likely to comprise a mosaic of private and public ownerships operating a variety of management regimes. These regimes should be subject to a degree of planning or other control and supported, where appropriate, by public funding and other incentives, to ensure that the quality of the landscape/seascape and the relevant local customs and beliefs are maintained in the long term.

Equivalent Category in 1978 System Protected Landscape